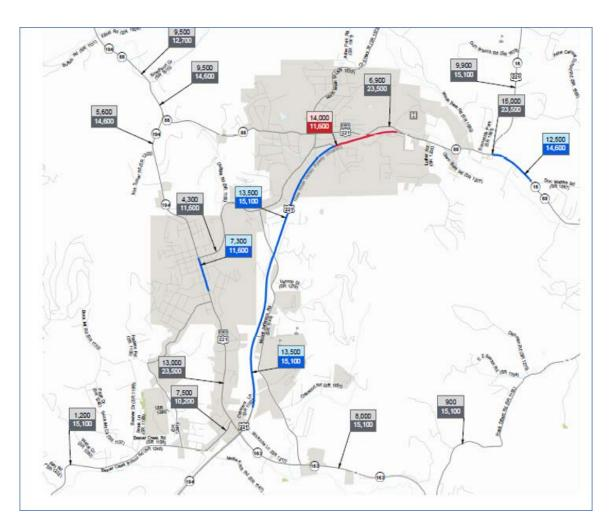
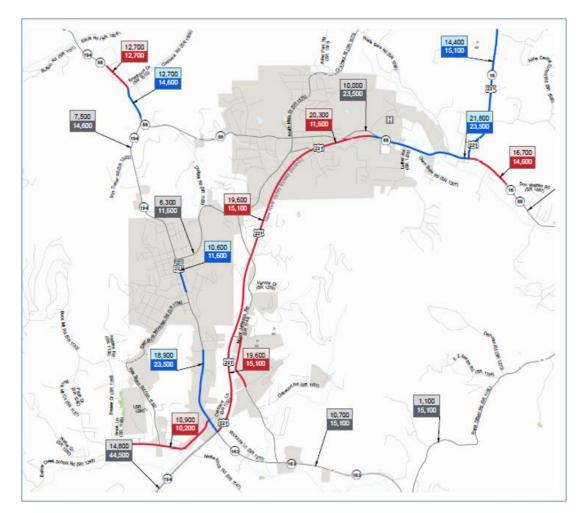
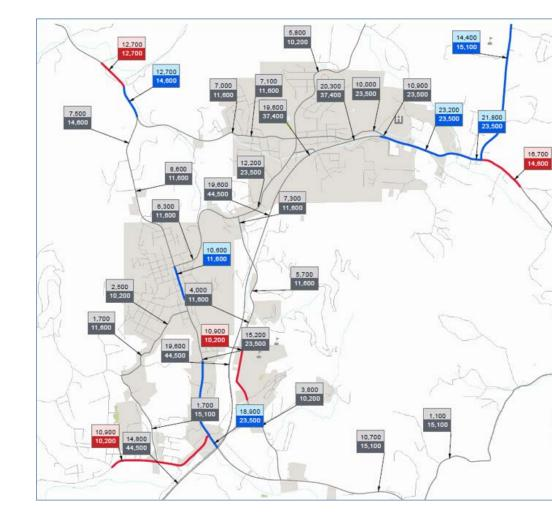
Base Year (2019) Highway Analysis


Future Year (2050) Highway Analysis



Future Year (2050) Highway Analysis w/ TIP








ASHE COUNTY CTP Analysis and Information

Volume and Capacity Ratio Features (Base Year 2019)



Other Features

Studied Roads

MPO Boundary

High Country RPO







Full report at: IN https://connect.ncdot.gov/AsheCountyCTPUpdate

Sheet 1

Base map date: January 10, 2022

Legal Disclaimer

This product contains mapping data for informational and planning purposes only, and is subject to change. Users should review or consult the primary data sources to ascertain the usability of the information.

WORKING COPY Plan Date: February 03, 2023